

Figure 4.1: Route Option GE1 - North-West Swords

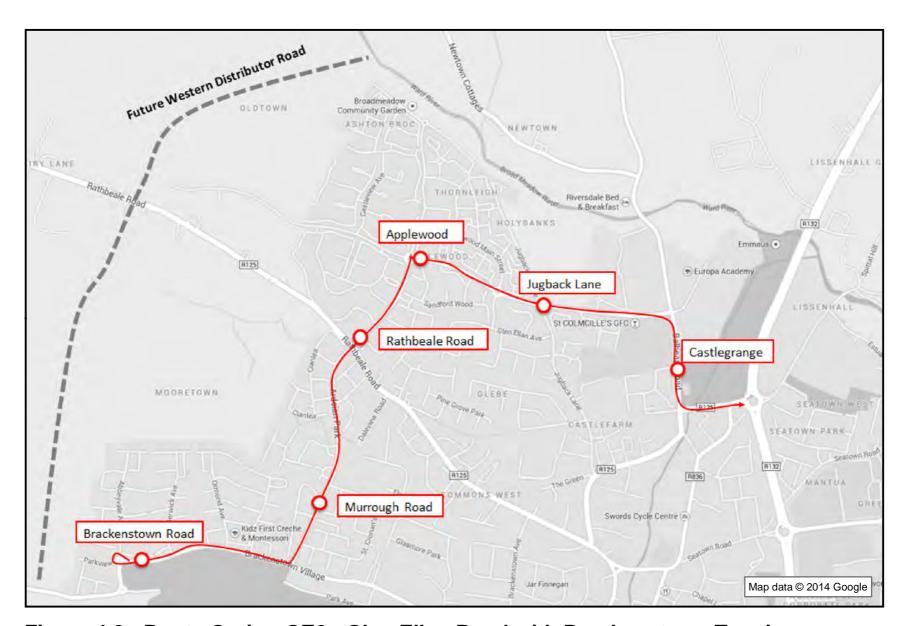
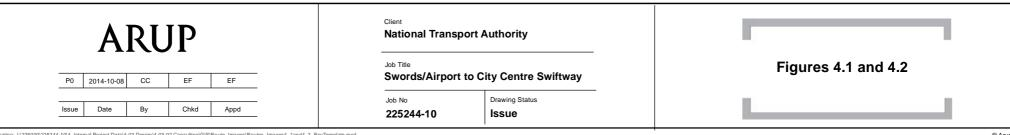


Figure 4.2: Route Option GE2 - Glen Ellan Road with Brackenstown Terminus



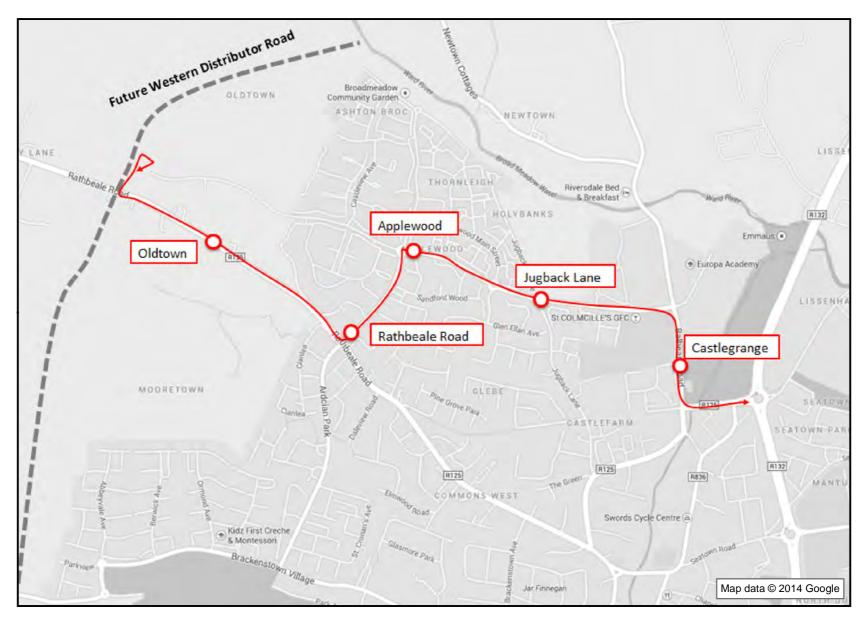


Figure 4.3: Route Option GE3 - Glen Ellan Road and Rathbeale Road with Oldtown Terminus

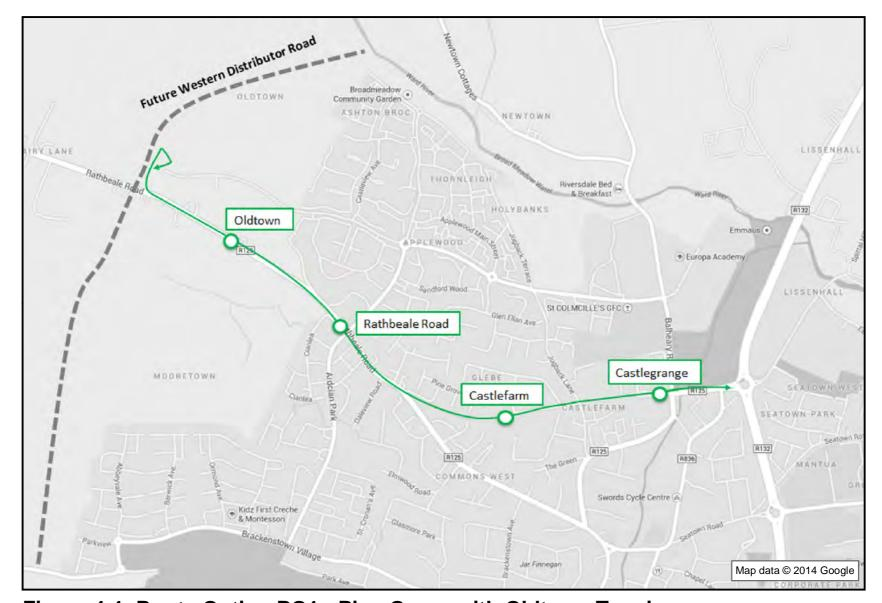
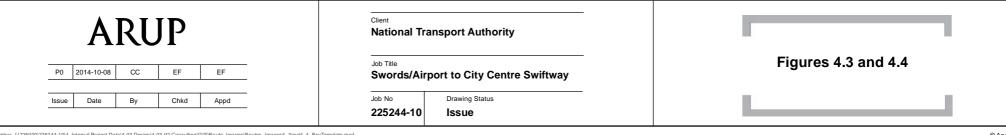


Figure 4.4: Route Option PG1 - Pine Grove with Oldtown Terminus



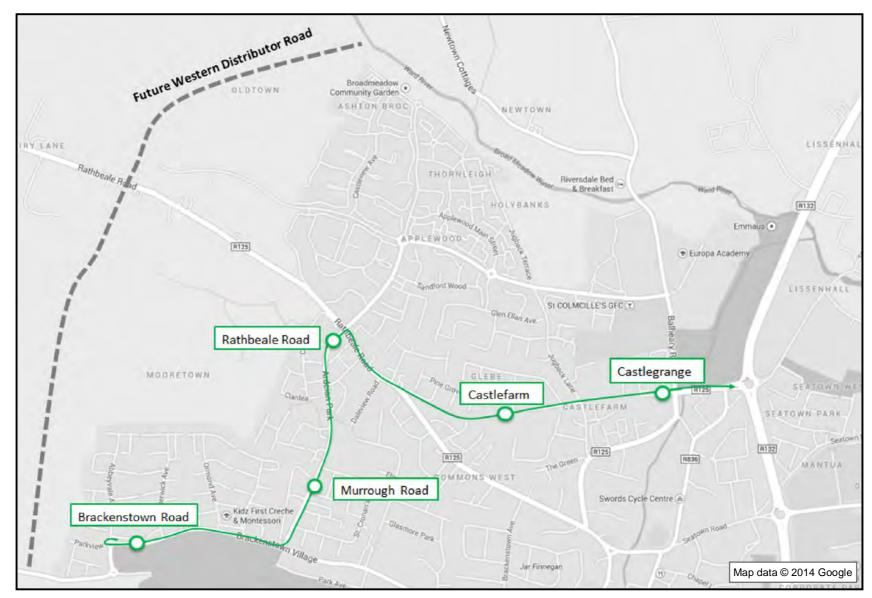


Figure 4.5: Route Option PG2 - Pine Grove with Brackenstown Terminus

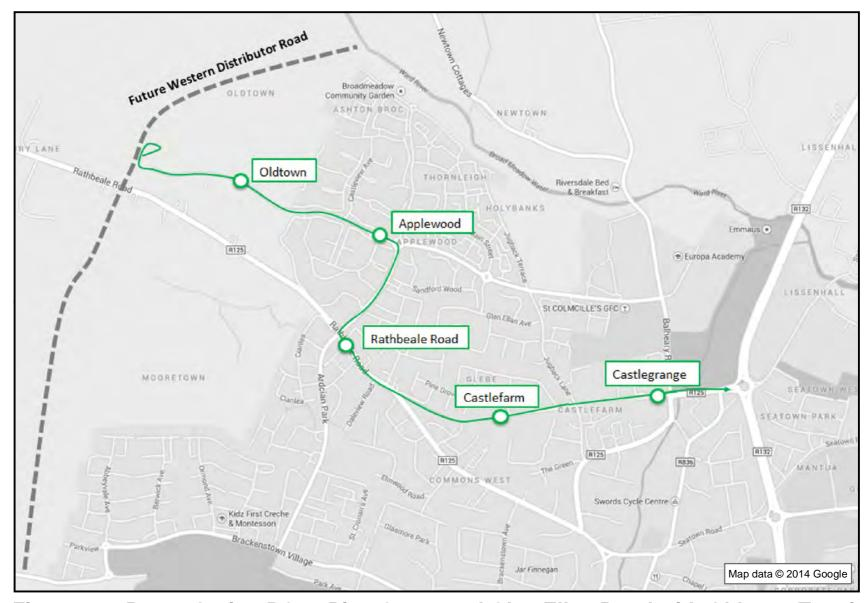
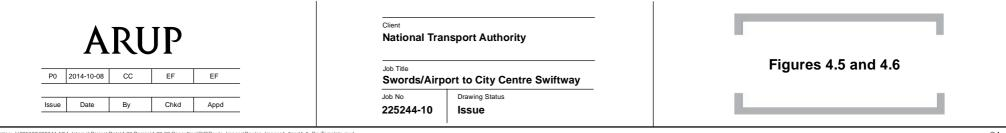


Figure 4.6: Route Option PG3 - Pine Grove and Glen Ellan Road with Oldtown Terminus



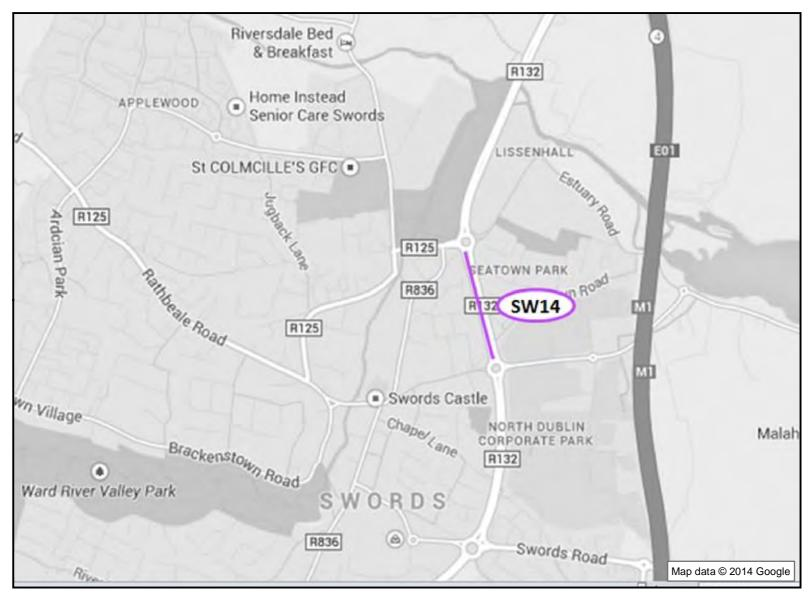


Figure 4.7: Route Option SW14 - R132 from Estuary Roundabout to Seatown Roundabout (Fixed Route)

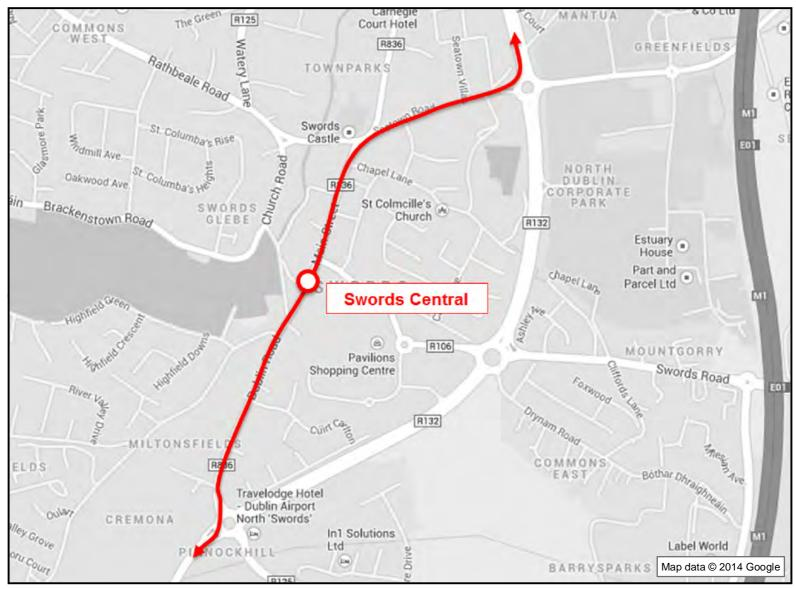
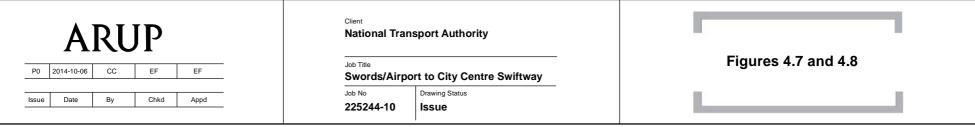


Figure 4.8: Route Option SW16 - Swords Main Street



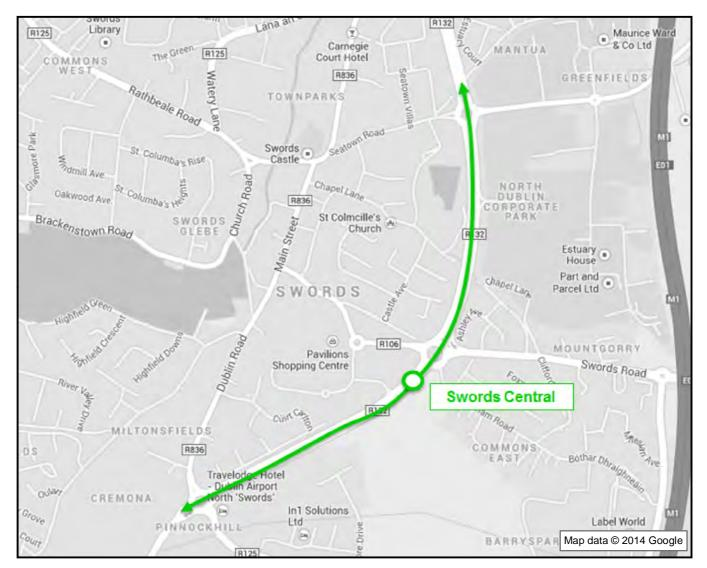


Figure 4.9: Route Option SW17 - R132 Swords Bypass

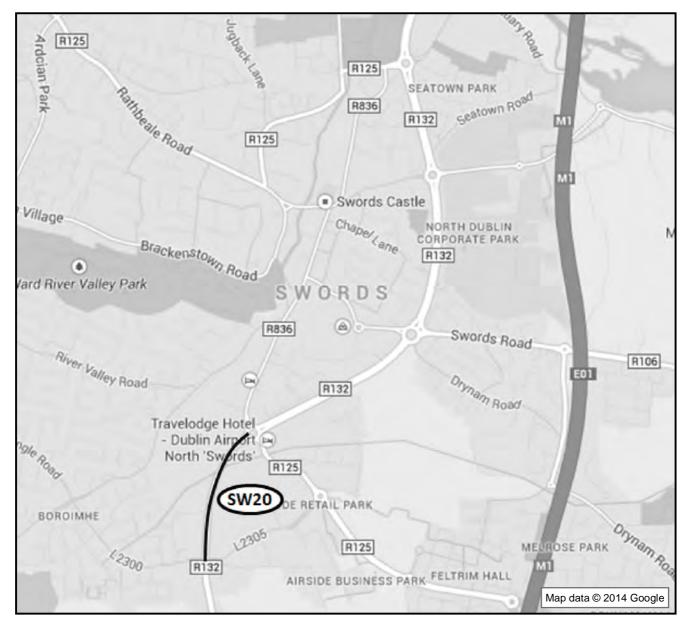
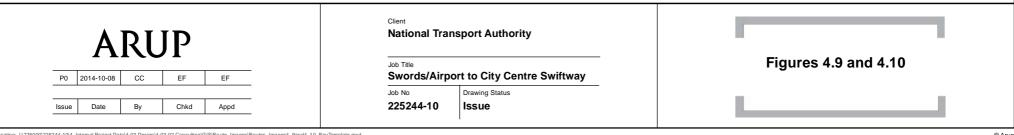


Figure 4.10: Route Option SW20 - R132 between Pinnockhill roundabout and Airside Retail Park (Fixed Route)



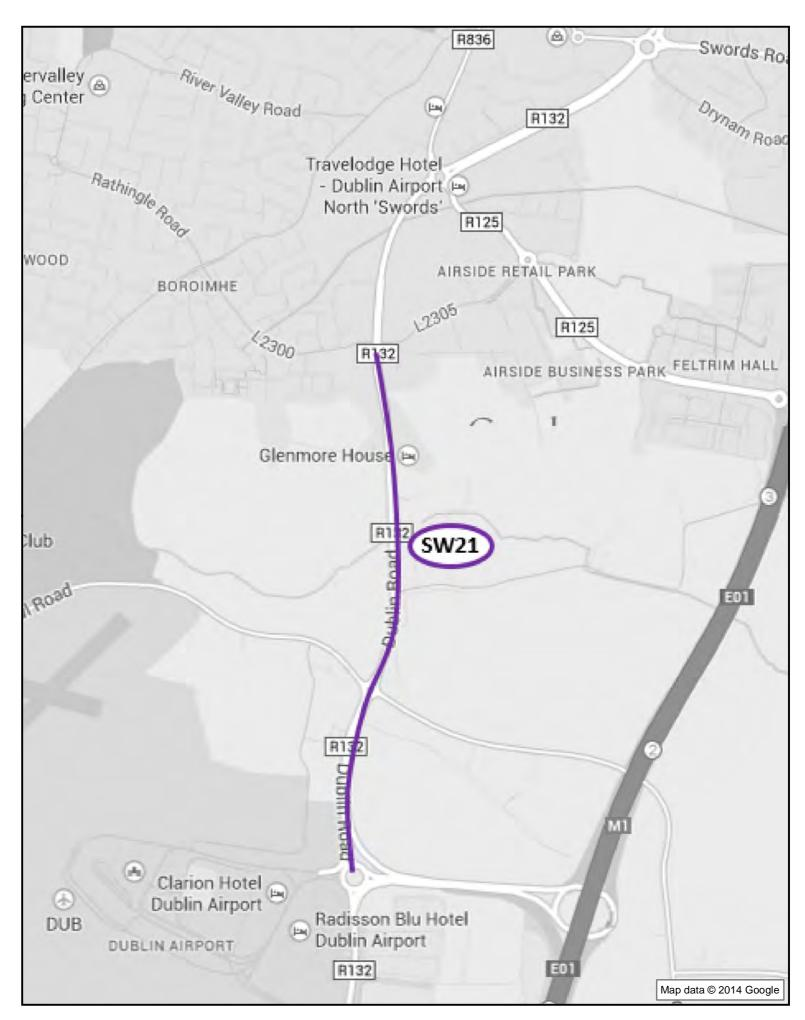
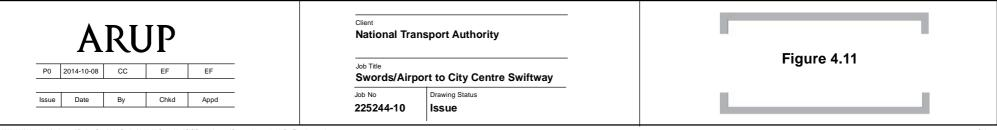


Figure 4.11: Route Option SW 21 - R132 from Airside Retail Park to the Airport Roundabout (fixed route)



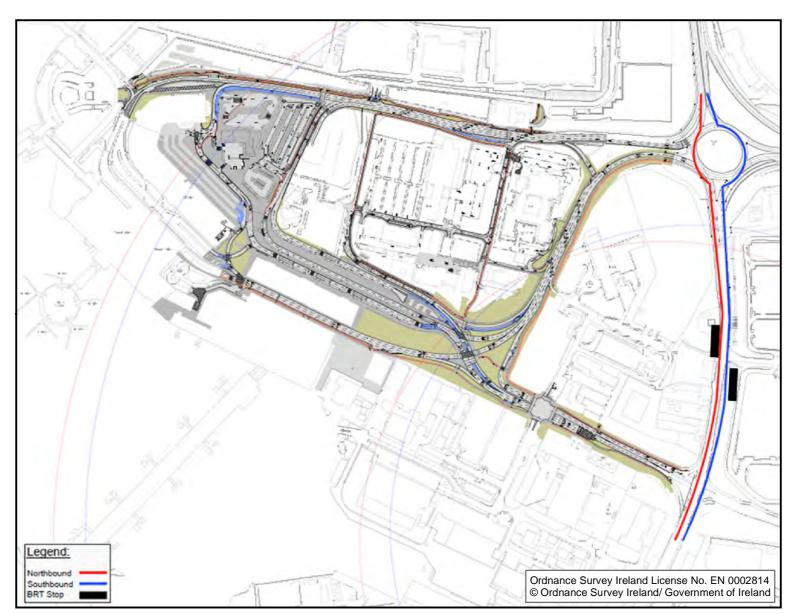


Figure 4.12: Route Option DA0

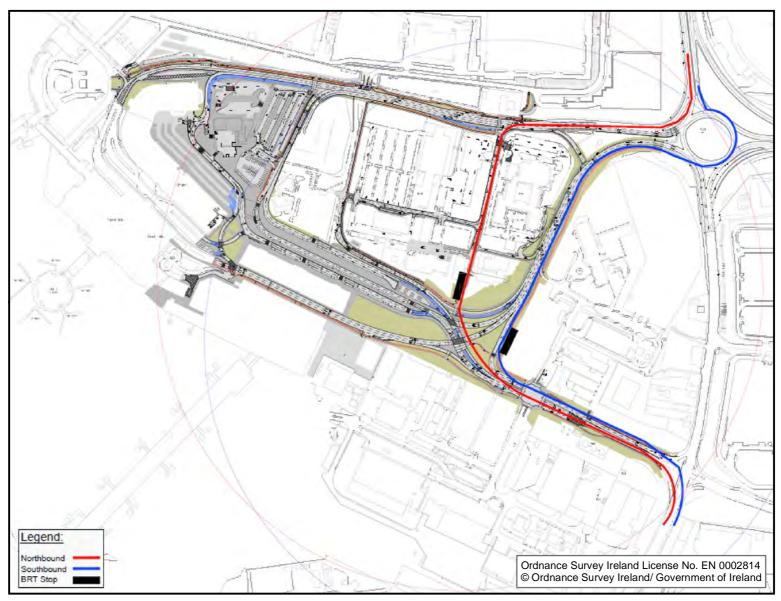
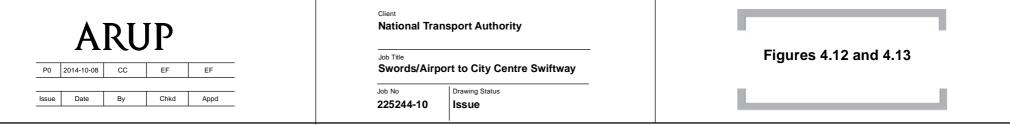


Figure 4.13: Route Option DA1



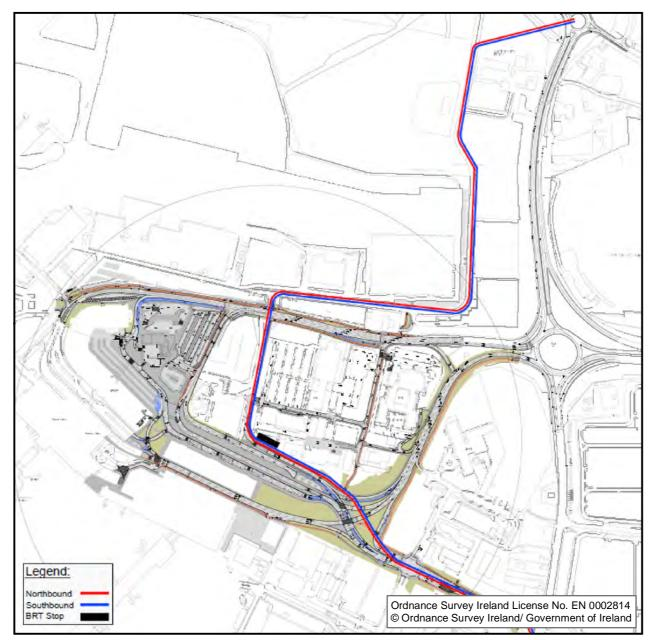


Figure 4.14: Route Option DA2

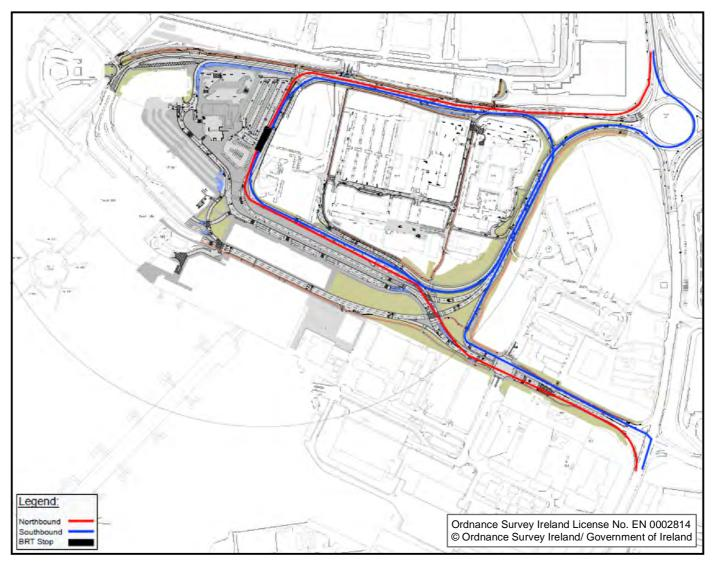
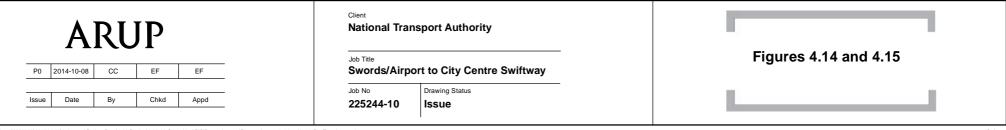


Figure 4.15: Route Option DA3



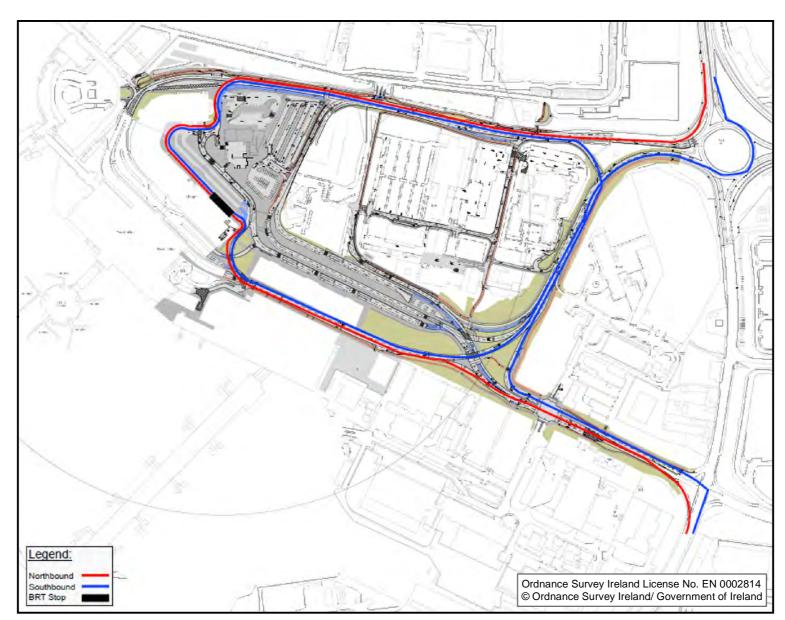


Figure 4.16: Route Option DA4

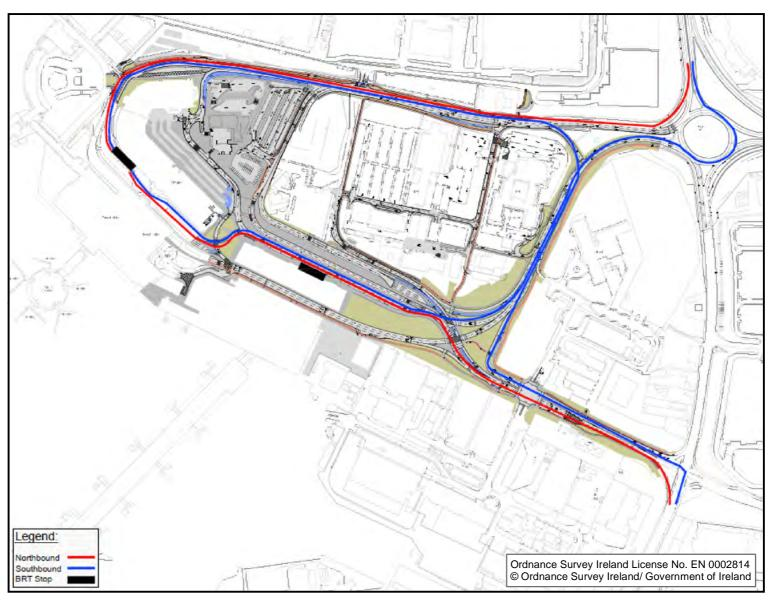
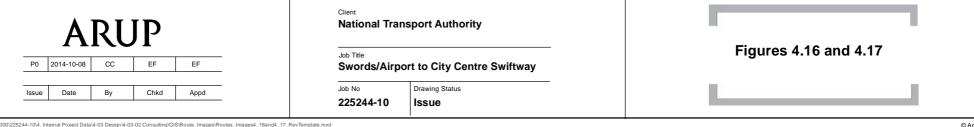


Figure 4.17: Route Option DA5



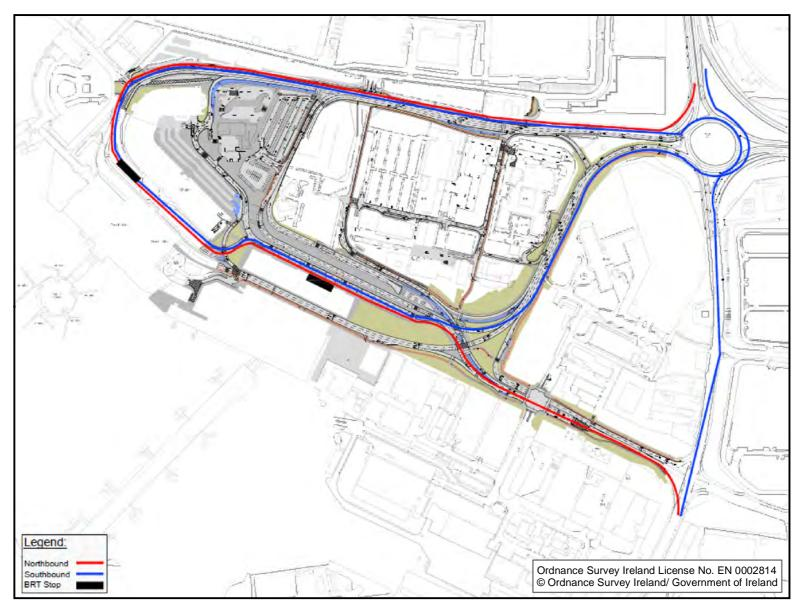


Figure 4.18: Route Option DA6

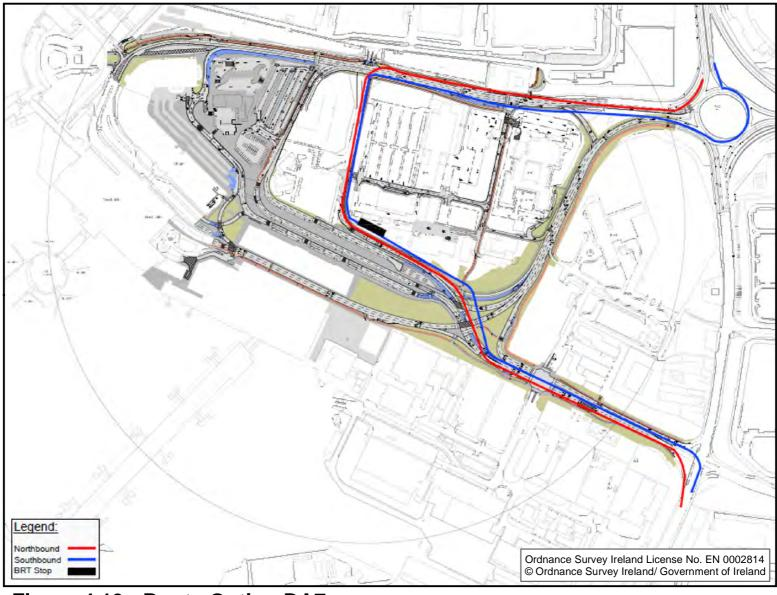


Figure 4.19: Route Option DA7

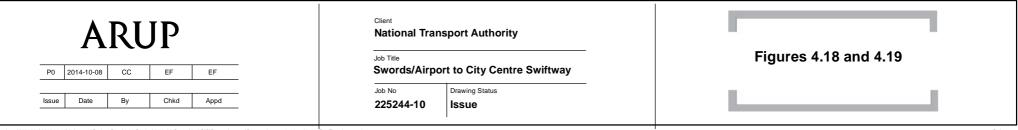
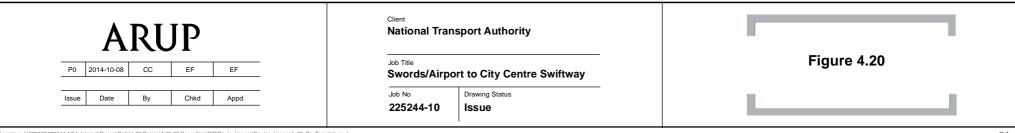




Figure 4.20: Route Option SY4 - R132 from Corballis Road South to its junction with the R104 (Coolock Lane) (Fixed Route)



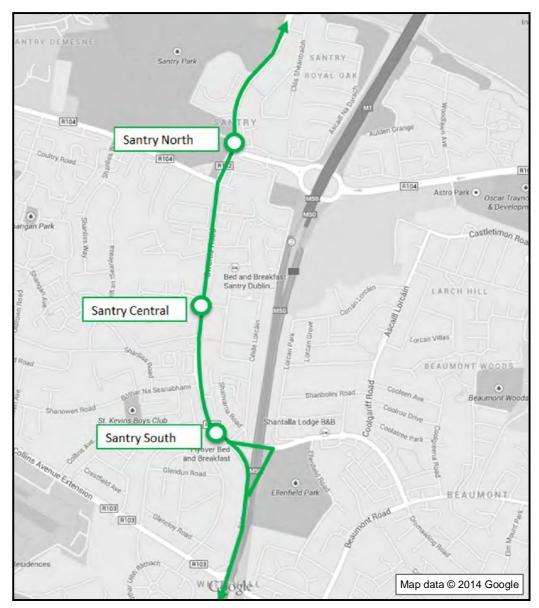


Figure 4.21: Route Option SY1 - Santry village

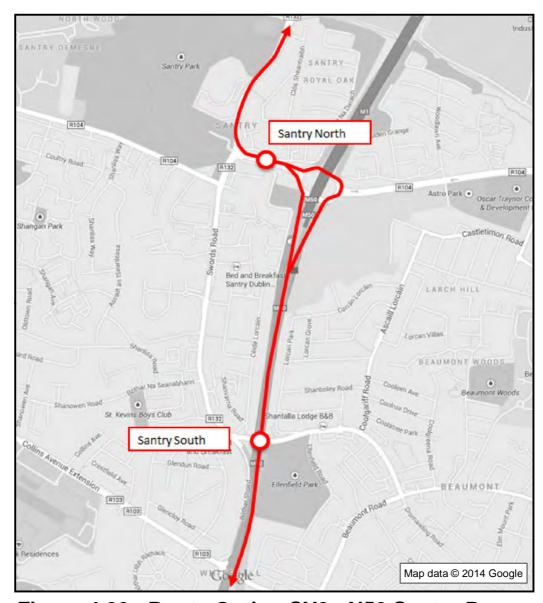
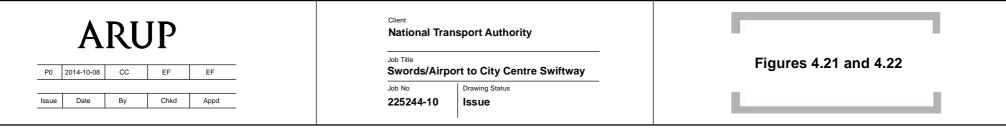


Figure 4.22: Route Option SY2 - N50 Santry Bypass



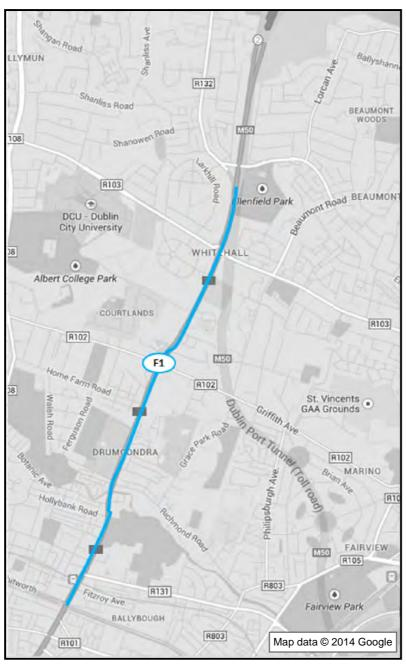


Figure 4.23: Route Option F1 - R132 from the N50 junction to the Royal Canal (Binns Bridge) (Fixed Route)

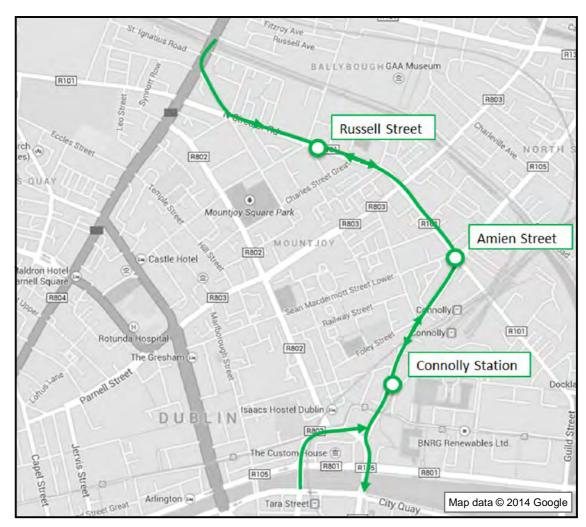


Figure 4.24: Route Option N1 – North Circular Road / Amiens Street



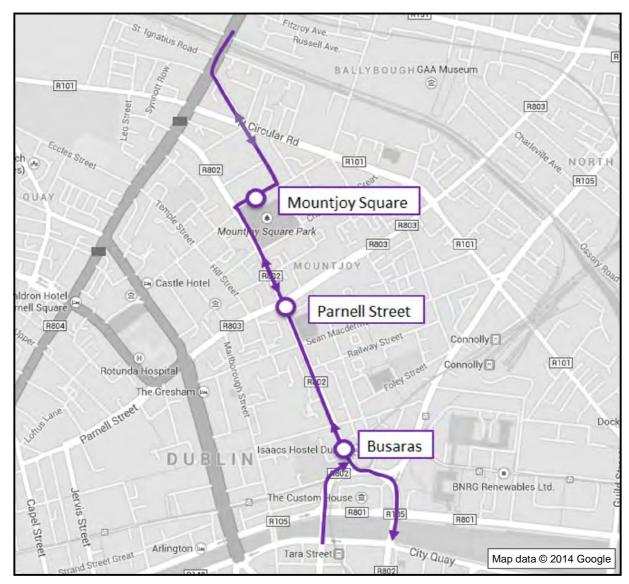


Figure 4.25: Route Option N2 - Belvidere Road / Mountjoy Square / Gardiner Street

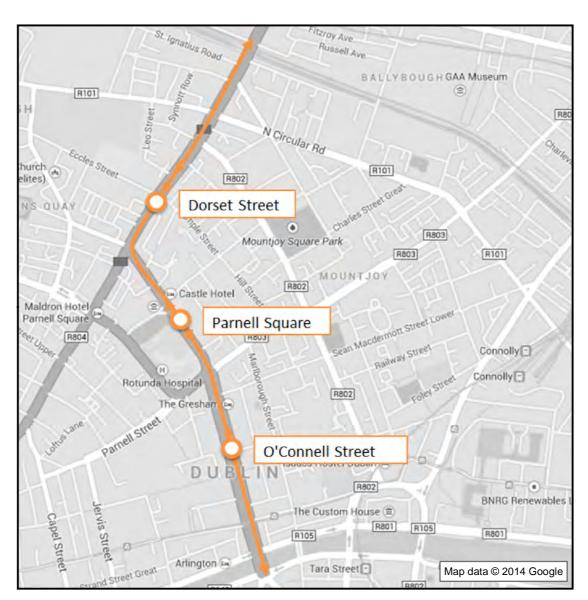
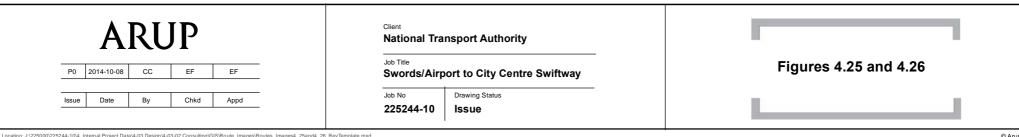


Figure 4.26: Route Option N3 - Dorset Street / Frederick Street North / O'Connell Street



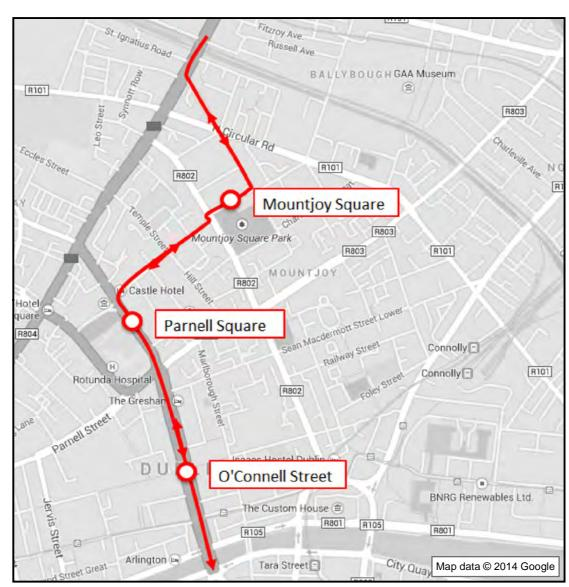


Figure 4.27: Route Option N4 - Belvidere Road / Mountjoy Square / Great Denmark Street / O'Connell Street

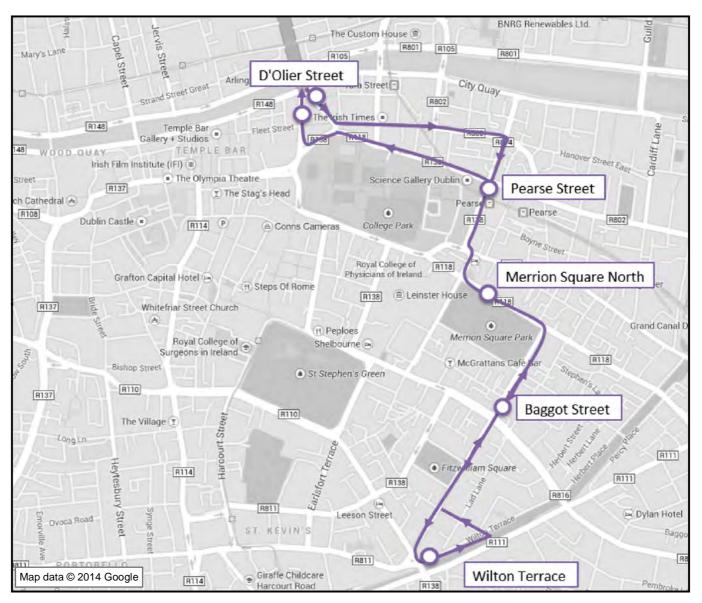
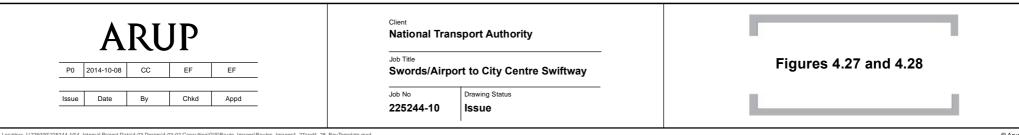


Figure 4.28: Route Option S1 - Pearse St. / Merrion Sq. / Fitzwilliam St.



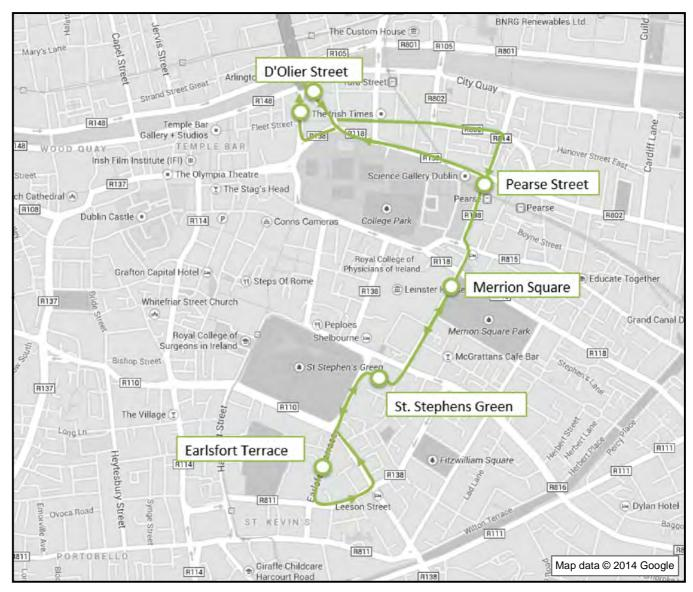


Figure 4.29: Route Option S2 - Pearse St / Merrion Street / St. Stephens Green East

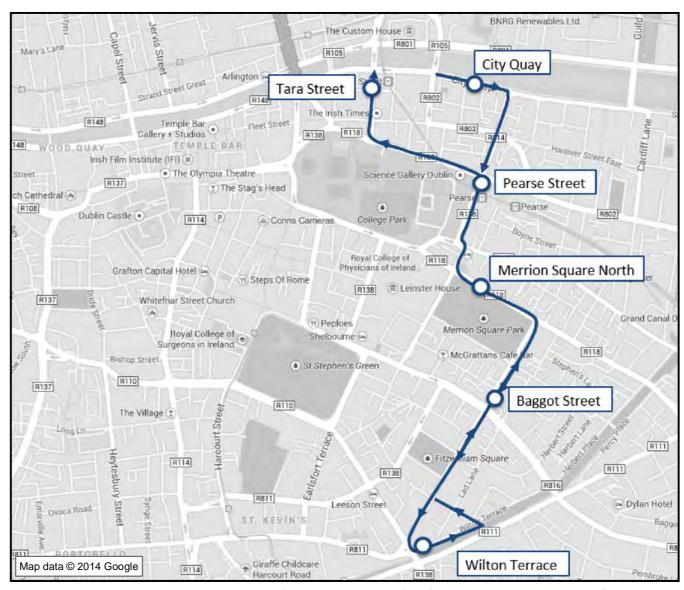
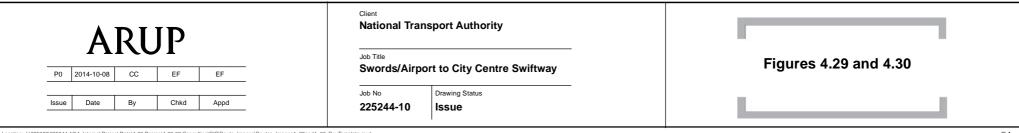


Figure 4.30: Route Option S3 - Pearse St / Merrion Square / Fitzwilliam St



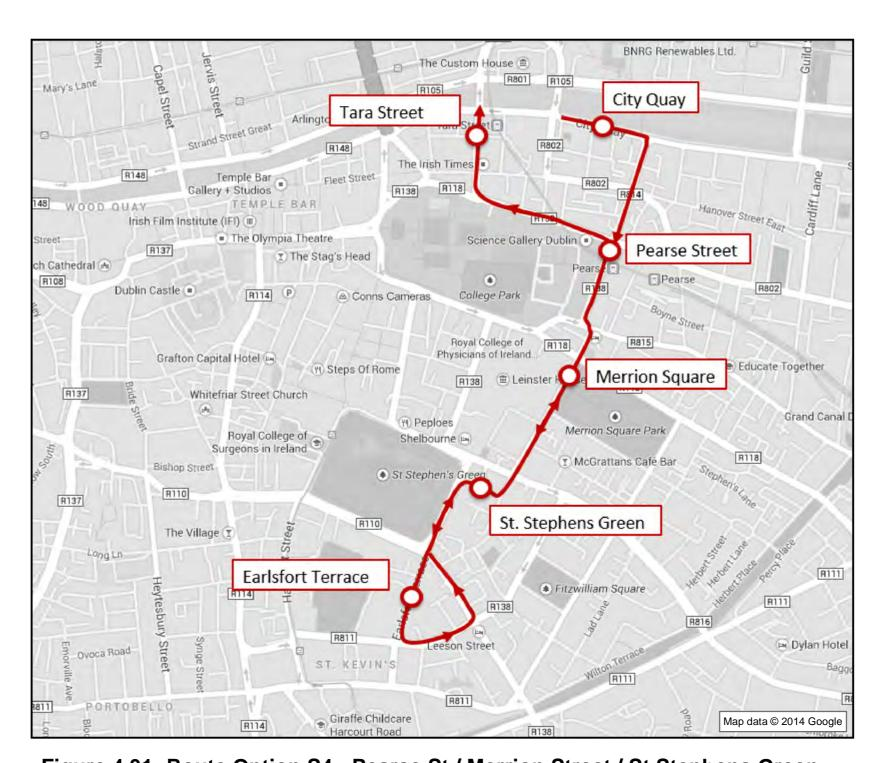


Figure 4.31: Route Option S4 - Pearse St / Merrion Street / St Stephens Green

